

Habitat suitability and environmental niche comparison of cold-water coral species along the Brazilian continental margin

R. V. Barbosa, A. J. Davies, P. Y. G. Sumida

▶ To cite this version:

R. V. Barbosa, A. J. Davies, P. Y. G. Sumida. Habitat suitability and environmental niche comparison of cold-water coral species along the Brazilian continental margin. Deep Sea Research Part I: Oceanographic Research Papers, 2020, 155, pp.103147. 10.1016/j.dsr.2019.103147. hal-02921156

HAL Id: hal-02921156

https://hal.science/hal-02921156

Submitted on 30 Nov 2020

HAL is a multi-disciplinary open access archive for the deposit and dissemination of scientific research documents, whether they are published or not. The documents may come from teaching and research institutions in France or abroad, or from public or private research centers.

L'archive ouverte pluridisciplinaire **HAL**, est destinée au dépôt et à la diffusion de documents scientifiques de niveau recherche, publiés ou non, émanant des établissements d'enseignement et de recherche français ou étrangers, des laboratoires publics ou privés.

Deep-sea Research Part I-oceanographic Research Papers January 2020, Volume 155 Pages 103147 (12p.) https://doi.org/10.1016/j.dsr.2019.103147 https://archimer.ifremer.fr/doc/00607/71927/ **Archimer** https://archimer.ifremer.fr

Habitat suitability and environmental niche comparison of cold-water coral species along the Brazilian continental margin

Barbosa Romina 1, 4, *, Davies A. J. 2, 3, Sumida P. Y. G. 4

- ¹ UBO, Lab Sci Environm Marin LEMAR, Plouzane, France.
- ² Bangor Univ, Sch Ocean Sci, Anglesey, Wales.
- ³ Univ Rhode Isl, Dept Biol Sci, Kingston, RI 02881 USA.
- ⁴ Univ Sao Paulo, Inst Oceanog, 191 Praca Oceanog, BR-05508120 Sao Paulo, SP, Brazil.
- * Corresponding author: Romina Barbosa, email address: rominavanessa.barbosa@univ-brest.fr

Abstract:

In face of increasing anthropogenic disturbance in the deep sea, it is a priority to better understand the regional distribution of cold-water corals (CWC). These organisms create some of the most species-rich habitats in the deep sea and, for this reason, they must be properly protected and managed. In this study, we aimed to identify suitable habitat for multiple CWC taxa off the Brazilian continental margin and compare their environmental niches. Habitat suitability models were developed using the Maxent approach, which allowed for the prediction of species distribution and for the identification of potential 'hot spot' areas that may be important for biodiversity conservation. Ecological niches were determined by a PCA-env approach, and niche similarity and equivalence were evaluated based on niche overlap using the Schoener's D metric. Potentially suitable habitat for Octocorallia covered a broad latitudinal range encompassing nearly the entire Brazilian continental margin, whereas Scleractinia had greater potentially suitable habitat in the Central and Southern areas. Scleractinian species were observed to slightly differ in their environmental niche, with non-reef-forming species being more tolerant to a wider range of environmental conditions in comparison with reef-forming species, inhabiting a wider area of the South American continental margin. Due to the high potential suitability for several CWC species, the Central and Southern parts of the Brazilian continental margin should be considered as potential areas high CWC diversity. Considering the current state of the art and strategic assessment tools, these areas are important targets for conservation, management, and environmental impact assessment. Most reefforming species had similar but not directly equivalent ecological niches, indicating that mapping efforts and management planning should consider CWCs at the species level.

Highlights

Description Descr

Keywords: Deep-sea corals, Habitat suitability modelling, Lophelia pertusa, Environmental niche, Southwestern Atlantic, Octocorallia, Scleractinia

INTRODUCTION

46

47

48

49

50

51

52

53

54

55

56

57

58

59

60

61

62

63

The deep sea (>200 m depth), the largest biome on Earth that covers 65% of the surface, has been recognized to be environmentally and biologically diverse, providing several important ecosystem services for humans (Thurber et al., 2014). Cold-water corals (CWC) create highly heterogeneous deep-sea habitats that can be used by other organisms as feeding grounds, refuge and/or substrate (Henry et al., 2009; Buhl-Mortensen et al., 2010). In the case of some reef-forming stony coral species (Order Scleractinia) these habitats can be many kilometers long and hundreds of meters high (Roberts et al., 2006). Non reef-forming scleractinian species and the soft corals from the subclass Octocorallia also provide habitat due to their occurrence within dense and often diverse aggregations known as coral gardens (Roberts et al., 2009) in both hard and soft bottoms. CWC are azooxanthellate corals and present a wide bathymetric distribution generally extending deeper than 50 m water depth (Cairns, 2007). Ecosystems formed by CWC generally have a high biodiversity of associated fauna and are considered some of the most species-rich habitats in the deep sea (Freiwald et al., 2004). However, CWC have a slow growth rate, high fragility (Hall-Spencer et al., 2002) and low recovery potential (Reed et al., 2007; Huvenne et al., 2016), consequently, they are considered to form vulnerable marine ecosystems (VME).

64 There are six main reef-forming Scleractinian cold-water coral species: Lophelia pertusa (= Desmophyllum pertusum, Linnaeus, 1758); Madrepora oculata Linnaeus, 65 66 1758; Solenosmilia variabilis Duncan, 1873; Enallopsammia profunda Pourtalès, 1868; 67 Goniocorella dumosa Alcock, 1902; and Oculina varicosa Le Sueur 1820 (Freiwald et 68 al., 2004). Their importance, distribution and abundance, varies amongst regions 69 (Freiwald et al., 2004). L. pertusa is considered as the primary reef-forming species in the 70 deep-sea with an almost world-wide distribution (Davies and Guinotte, 2011). M. oculata 71 is widely distributed in the Northeast Atlantic and Mediterranean (Reveillaud et al., 2008; 72 Orejas et al., 2009; Vertino et al., 2010; Gori et al., 2013), whilst S. variabilis is 73 concentrated within New Zealand waters (Cairns, 1995; Tracey et al., 2011). In the last 74 decade, habitat suitability models have helped to better understand CWC distribution at 75 both regional and global scales (e.g. Davies et al., 2008; Tittensor et al., 2009; Davies and 76 Guinotte, 2011; Howell et al., 2011; Yesson et al., 2012; Vierod et al., 2014; Georgian et 77 al., 2014; Guinotte and Davies, 2014).

The area predicted using habitat suitability models is generally related to the ecological niche breadth of the species considered (Slatyer et al., 2013). Species that are geographically widespread normally present broader ecological niches given that they persist in an area with wider range of environmental conditions, whereas species with restricted distributions would have a narrower niche breadth (Gaston, 1997). Estimating the environmental niche of a given species allows for comparison between different species and may also indicate how sensitive species are to changes in the environment. Although it is possible to test niche similarity from the outputs of habitat suitability models, conceptual and statistical challenges exist with this approach (Broenniman et al., 2012). For example, meaningful niche divergences could be confounded with geographic distance because the environmental data used in species distribution models are often spatially correlated (McCormack et al., 2010). To address this, Broennimann et al. (2012) developed a mathematical approach that can describe species niches in a Principal Component Analyses delimited by the environmental conditions of the study area (PCAenv). This promising tool for conservation and management, allows the evaluation of species niche similarity and serves as a useful complement to habitat suitability models (e.g. Aguirre-Gutiérrez et al., 2015; Zhu et al., 2016).

The exploitation of deep-sea resources is increasing worldwide and there is an urgent need to have an adequate knowledge of the ecology of CWC to ensure that appropriate management strategies are applied (e.g. Morato et al., 2006; Davies et al., 2007). For instance, bottom trawling represents a main threat to CWC (Fosså et al., 2002; Buhl-Mortensen et al., 2016; Buhl-Mortensen, 2017). Oil and gas offshore activities could potentially impact CWC (reviewed in Cordes et al., 2016) and, particularly, the 2010 accidental Deepwater Horizon oil spill in the Gulf of Mexico have showed negative effects on CWC also at 22 km away from the spill site (Fisher et al., 2014) and even 7 years after (Girard and Fisher, 2018). Furthermore, deep-sea mining of massive polymetallic sulfates deposits and cobalt-rich ferromanganese crusts may potentially negatively affect some CWC communities in the near future (Miller et al., 2018).

Three out of six main scleractinian reef-forming species, i.e. *L. pertusa*, *S. variabilis*, *M. oculata*, together with *E. rostrata*, are known to coexist along the Brazilian continental slope (Castro et al., 2006; Kitahara, 2007; Pires et al., 2007; Cavalcanti et al., 2017). With a coastline of 7,491 km, Brazil accounts for a large proportion of the South American continental margin. This is an extensive area where fisheries, oil and gas

exploration are important and ongoing activities. Deep-sea fisheries in the South-eastern Brazilian EEZ (Exclusive Economic Zone) have been estimated to have swept the available area more than once from 2003 to 2011 (Port et al., 2016). In addition, fishing intensity has increased, particularly in the continental slope, from 2000 onwards, due to government policies that stimulated foreign trawlers to occupy deep areas (Perez et al., 2009). Furthermore, the oil and gas production has increased during recent years. Approximately 70% of Brazilian oil production occurs within deep-sea basins (Bernardino and Sumida, 2017). Despite the magnitude and potential environmental impacts, there are few studies analysing the impact of these activities on CWC communities within this region (e.g. Kitahara, 2009; Port et al., 2016).

In this study, we evaluated the habitat suitability distribution and niche of several CWC species along the Brazilian continental margin and slope. We aimed to better understand differences in CWC potential distribution and corresponding environmental niches. We compared the Octocorallia Subclass and Scleractinia Order and then focused on several scleractinian species. Six species of scleractinians were studied in order to compare their niche and potential distributions representing diverse types of CWC VMEs. Four reef-forming species *L. pertusa*, *M. oculata*, *S. variabilis* and *E. rostrata* and two non-reef-forming corals, *Cladocora debilis* Milne Edwards and Haime, 1849 and *Deltocyathus* Milne Edwards & Haime, 1848. The former type of species represents reef presence or possible reef-habitat formations and the latter type represents possible coral fields, being *C. debilis* a colonial species and *Deltocyathus* spp. a solitary cup-coral genus. The results presented here are a fundamental step in better understanding CWC distribution and their possible sensitivity to environmental changes both natural and human-induced within the Brazilian continental margin and slope.

METHODS

Study area

The present study focused on the Brazilian continental margin and slope, but also included international waters to 25° W (Figure 1 a). The Brazilian continental margin was divided into four areas from north to south based upon their oceanographic and biological characteristics (after the REVIZEE program - Brazilian project on Living Resources in the Exclusive Economic Zone, Anon. 2006, www.mma.gov.br/revizee) as follows: (1) The North Brazil Shelf including the Amazonia, hereafter referred as the "North Area"; (2) the tropical north-eastern Brazil area, including São Pedro and São Paulo and Fernando de Noronha archipelagos and Rocas Atoll as the "North-eastern Area"; (3) the Eastern Brazil and Trindade and Martin Vaz Islands as the "Central Area"; and (4) the warm temperate South-eastern Brazilian area as the "South Area", including the Rio Grande Rise (Figure 1 b).

Species data

A database was compiled using all available CWC records in the Brazilian continental margin from three sources: (1) records in available databases, including the Ocean Biogeographic Information System (OBIS) and the REVIZEE program; (2) records from specific literature sources, and (3) field observations using remotely operated vehicles in Campos Basin (Cavalcanti et al., 2017) (Table 1, Supplemental material). Octocorallia records were mainly from the North and Central Brazilian areas and principally from 30 to 150 m depth, i.e. mesophotic habitats. In order to exclude zooxanthellate corals, we used only records deeper than 50 m (Cairns, 2007). To model habitat suitability of each taxon, all records were filtered to provide only one record per analysis cell (ca. 1 km²) (Table 1, Figure 1 b). We selected mostly published species records to ensure a good taxonomic classification at species level. Furthermore, records from other sources were used at taxonomic level higher than genera to avoid possible identification errors.

Environmental data

A total of 34 environmental variables were used to model species habitat suitability (after Davies and Guinotte, 2011). They were classified in seven broad categories (after Yesson et al., 2012): carbonate variables (CARB), bathymetric variables (BATH), hydrodynamic variables (HYDRO), productivity variables (PROD), oxygen variables (OXY), chemical variables (CHEM), and temperature variable (TEMP) (Table 2). These categories were selected based on biological knowledge or single-factor analysis (Yesson et al., 2012). After subset the variables into top-level categories, only a single variable per category was selected by creating species distribution models for each variable on its own, calculating the validation area under the curve (AUC, see below) and retaining the most important variable per category for the final analysis (Phillips et al., 2009).

Maxent model predictions

Maxent version 3.3.3k (Phillips et al., 2006) was used to model habitat suitability. Presence records were randomly divided in two subsets, one with 70% of records to train the model and one with the remaining 30% to testing the models. Models were run with the default parameters of Maxent i.e., convergence threshold of 10^{-5} , a maximum of 500 iterations, and a regularization multiplier of 1. The importance of each variable on each final model was assessed using a Jackknifing procedure (Phillips et al., 2009). This procedure compares the contribution of each variable between two models, one without the variable and a second including it, thereby determining how much new information the variable contributes to a model and how much is lost when that variable is omitted. Final model predictions were presented as maps showing a predicted continuous habitat suitability value. In order to contrast predictions from different taxonomic groups, these outputs were converted into binary values (0 = unsuitable, 1 = suitable) based on the maximum sum of sensitivity plus specificity test threshold (Jiménez-Valverde and Lobo, 2007; Liu et al., 2013). This representation allowed to identify potentially suitable areas for multiple taxon as potential areas of hotspot of cold-water coral diversity.

Species niche comparisons

In order to describe and compare the environmental niches, we have represented the species niche in a multivariate space, measured the niche overlap and tested their similarity and equivalence. The spatial niche occupied by each species was represented by an environmental principal component analysis (PCA-env) approach (after Broennimann et al., 2012) using the seven most important environmental variables for each taxon (see environmental data session for the variables selection). Despite differences between Octocorallia and Scleractinia carbonate structures (calcite vs aragonite, respectively), a unique environmental space is needed to compare their species niche. Then, whilst not biologically relevant for Octocorallia, aragonite saturation state (AST), which was highly correlated with the Calcite saturation state (CST) (r > 0.9), was used to construct the PCA-env.

Species occurrences were disaggregated with a minimum distance equal to the grid resolution (ca. 1 km) to reduce sampling bias. The environmental space, delimited by the axes, was set to 100×100 cells. These cells were used to generate a 'smoothed' Kernel density of the filtered occurrences, as well as of the available environmental conditions (in the focal areas, Figure 1). The occupancy of the environment by the entity was calculated in each cell (Broennimann et al., 2012). Niche overlap was estimated using Schoener's D metric, which ranges from 0 (no overlap) to 1 (complete overlap) (Schoener, 1970). This metric is used to test niche similarity and equivalence, comparing the observed D value and the probability distribution of overlap values resulted from simulated species occurrence distributions (Warren et al., 2008). The application of a smoother kernel to standardize species densities allowed moving from the geographical space to the multivariate environmental space, making the analysis independent of sampling effort and environmental space resolution (Broennimann et al., 2012).

Similarity and equivalence tests are used to evaluate if the environmental niches of two species are more similar than expected by chance and if both species have the same use of the niche space, respectively (Warren et al., 2008). The similarity test for each species pair (a and b) consisted of two reciprocal comparisons. The observed D value is compared with the probability distribution of overlap values created from simulations of random points in the background area. Then, the real overlap is compared with the overlap between randomly distributed species in the area (same n of species presence points and with "background" being the studied area). Whereas equivalence test consisted in the comparison of the observed D value and the probability distribution of overlap values

from simulated species distribution randomly created from the real presence points of both species (Warren et al., 2008). Since the species have broad regional and global distributions, high dispersal capacity is expected, thus, the background area represented a variety of ecological space that they could colonize as suggested by Barve et al. (2011). The tests were based on 100 iterations. All the analyses were done in R (R Development Core Team, 2010) with the "ecospat" package (Broennimann et al., 2016).

Niche density center and niche breadth were calculated to determine how the niches differed, considering the two main principal components. The former indicates the optimal environmental conditions for the species, while the latter described the capacity of a species to tolerate deviations from the optima. Smaller values indicated that the species occupies a more restricted or specialized niche, and larger values that the species has a wider environmental niche. Niche density center was calculated as the mean of the Kernel's density value calculated from 10000 random points inside of the environmental niche space of each taxon. Niche breadth was estimated as the proportion of the available environmental conditions delimited by the axes (100×100 cells) that were estimated as occupied in the PCA-env, i.e., the percentage of available conditions inhabited by the species (represented as percentage). To better represent niche center position differences, the change from Scleractinia niche center to the specific species was represented with an arrow in the representation of its environmental niche plot.

RESULTS

249 Occupied environmental conditions

The environmental conditions occupied by Octocorallia and Scleractinia were mostly in waters saturated with calcite and aragonite respectively (i.e., $\Omega \ge 1$), although there were some Scleractinia occurrences found in aragonite-depleted waters (Fig 2a). Octocorallia and Scleractinia were mainly present in depth shallower than 1250 m (Fig 2b). Octocorallia occurrences were found across a broad range of current velocities from 0 to 0.20 m s⁻¹, whereas Scleractinia were found at sites with velocities lower than 0.1 m s⁻¹ (Fig 2c). Both, Octocorallia and Scleractinia were found in sites with POC that ranged from 0 to 50 gC C_{org} m⁻² y⁻¹ and in a range of dissolved oxygen conditions ranging between 4 and 5.5-ml l⁻¹, and silicate < 50µmol l⁻¹ (Fig 2d, e and f, respectively). Octocorallia occupied a wider temperature range (ca. 0-30 °C), while Scleractinia occupied waters less than 25 °C (Fig 2g).

The individual scleractinian species had slight differences between them: *E. rostrata*, *M. oculata*, *L. pertusa* and *S. variabilis* were restricted to current velocities lower than $0.5 \,\mathrm{m \, s^{\text{-}1}}$ (Fig 2j) and, together with *C. debilis* were limited to sites with POC lower than 20 g C_{org} m⁻² y⁻¹ (Fig 2k); *C. debilis* and *Deltocyathus* spp. were found in a smaller range of dissolved oxygen conditions, between 4.5- and 5.5-ml l⁻¹ (Fig 2l), and were found in waters with silicate concentrations < 50 μ mol l⁻¹ (Figure 2m and n, respectively): *L. pertusa* and *S. variabilis*, that were mainly restricted to < 20 μ mol l⁻¹ (Fig 2m): *S. variabilis* had the narrowest temperature range, with most occurrences in a maximum of 10 °C (Fig 2n).

Variable selection and contribution

Variables with the highest AUC from each category were selected for model construction, with the exception of aragonite saturation state (AST), which was selected for Scleractinia and each scleractinian species as they have aragonitic skeletons. Variables selected for final models of Octocorallia and Scleractinia were the same, with the exception of the carbonate variable (Table 3). The variables that most contributed to the final model for Octocorallia were calcite saturation state (CST), dissolved oxygen and temperature, whereas for Scleractinia were AST, depth and temperature (Table 4). Variables selected for specific models of *Deltocyathus* spp., *E. rostrata*, *M. oculata* and

L. pertusa were AST, depth, current velocity, POC, dissolved oxygen, silicate and temperature (Table 3). Whereas for C. debilis oxygen utilization was selected instead of dissolved oxygen and for S. variabilis salinity in place of silicate (Table 3). The final models demonstrated differences in the three variables that contributed most. C. debilis, Deltocyathus spp., E. rostrata, L. pertusa and M. oculata all showed that AST, depth and temperature were the best contributors for these species, whilst depth, POC and salinity were best for S. variabilis (Table 4).

Model performance and habitat suitable area

Octocorallia and Scleractinia models performed well, with AUC of 0.9681 and 0.9551 from test data, respectively. The distribution of suitable habitat for Octocorallia encompassed along the entire Brazilian continental margin, including the Vitória-Trindade seamount chain and Rio Grande Rise (30°S, 35°W) (Fig 3). Whereas the habitat suitability distribution of Scleractinia was more restricted to the Central and South area of Brazil, between 20°S 37°W and 30°S 50°W, including the Rio Grande Rise (Fig 3, ESM Fig 1 and 2, respectively). Both, Scleractinia and Octocorallia demonstrated an overlap in suitable habitat within the Central and South region, as well as in the Rio Grande Rise (Fig 3).

The scleractinian species-level models also exhibited acceptable model performance (Test-AUC: *C. debilis*, 0.9857; *Deltocyathus* spp., 0.9412; *E. rostrata*, 0.997; *L. pertusa*, 0.9902; *M. oculata*, 0.975; *S. variabilis*, 0.9935). Both, *C. debilis* and *Deltocyathus* spp., demonstrated suitable habitat around the South and Central areas, between 20°S 40°W and 42°S 23°W, covering a greater area of continental slope, in terms of bathymetric extent, than reef-forming species (Fig 3, ESM Fig 3 and 4). The reefforming species *L. pertusa* and *M. oculata* were concentrated around the Northeast, Central and South area (ESM Fig 5 and 6), whilst *E. rostrata* and *S. variabilis* were restricted to the Central and South area, especially the Vitória-Trindade seamount chain and Campos and Santos Basins (i.e., between 20°S 40°W and 42°S 23°W) (Fig 3 B and ESM Fig 7 and 8). Most scleractinian species overlapped in predicted suitable habitat in some regions of the Northeast area (Fig 3 b, i and ii); the Central area (in Vitoria-Trindade chain) (Fig 3 b, iii); the South area (Fig 3 b, iv); and the Rio Grande rise (Fig 3 b, v).

Ecological species niche comparison

Environmental niches of Scleractinia and Octocorallia were determined mainly by temperature, depth, CST, POC and regional flux (water current velocity) on the principal component 1 (PC1) and by dissolved oxygen and silicate on the second principal component (PC2). These two components explained ca. 65.5% and 18.5%, respectively, of the environmental conditions occupied (Fig 4 c). Octocorals had a wider environmental niche than Scleractinia, mainly along the PC1, covering 30% and 16% of the environmental conditions of the region, respectively (Fig 4 a and 4 b). The center of density of niches were highly differentiated between both groups reflecting the low niche overlap between Octocorallia and Scleractinia (*D*=0.28) (Table 5).

The environmental niche of Scleractinia presented two subcenters; corresponding to reef-forming and non-reef-forming species (Fig 4 b). The non-reef-forming species, i.e. *C. debilis* and *Deltocyathus* spp., had their density center displaced to the down-left indicating that their niches were determined by higher temperature, POC, current velocity, AST and dissolved oxygen, as well as shallower depths and lower silicate concentration (Fig 4 d and e). Both species had an environmental niche that covered the 8% of the environmental conditions available in the region. Reef-forming species had the niche density center displaced to the top-right showing opposite patterns to non-reefforming species (Fig 4 f to i). The environmental niche of *E. rostrata*, *L. pertusa*, *M. oculata* and *S. variabilis* covered 4%, 8%, 7% and 5% of the environmental conditions available in the region, respectively. The similarity niche hypothesis was accepted for most pairs of scleractinian species in both directions, except for *E. rostrata* compared to *C. debilis*, *Deltocyathus* spp. to *L. pertusa*, and for *M. oculata* to *S. variabilis*, in both directions (Table 5). The niche equivalence hypothesis was rejected for all Scleractinia species.

DISCUSSION

In this study, we developed habitat suitability distribution models built specifically for the main CWC taxa found along the Brazilian continental margin. These results represent significant improvement over previous model predictions for this region, which were derived from global scale predictions (i.e. Davies et al., 2008; 2011; Yesson et al., 2012). This improvement is largely determined by the new region-specific compilation of occurrence records and also the construction of a regional scale model, which has a higher capability to identify specific niche features as result of the use of a more focused range of background environmental conditions (Vierod et al., 2014). In addition, widely distributed species could exhibit regional or local niche differences for a variety of evolutionary and non-evolutionary reasons (Pianka, 1988; Lesica and Allendorf, 1995; Leibold et al., 2019) that are not captured in larger scale models. Representing regional ecological and environmental features allows for a stronger local predictive power (Osborne and Suarez-Seoane, 2002; Murphy and Lovett-Doust, 2007). This approach can thus greatly enhance the understanding of CWC habitat suitability within the Brazilian continental margin and also allowed for an evaluation of the overlap between the CWCs found within the region.

We observed geographical overlap in the predicted suitable habitat for Octocorallia and Scleractinia, as well as between individual scleractinian species in the Campos Basin, Santos Basin, Vitória-Trindade chain, Rio Grande rise and Pelotas Basin (South area). As CWCs constitute high biodiversity habitats in the deep (Henry and Roberts, 2017), we suggest that these areas may be of special interest, particularly for biodiversity conservation. This reinforces previous studies that highlight the regional importance of the Vitória-Trindade chain as a priority area for conservation (Meirelles et al., 2015; Pinheiro et al., 2015) and addresses the lack of information about the deep-sea biodiversity in the region. In the Southern area and Rio Grande Rise, however, the substantial overlap in Octocorallia and Scleractinia habitat suitability needs to be validated given there are no published presence records of octocorals from the Southern area, and there are no CWC records from the Rio Grande Rise. This highlights the need of surveys in these regions, particularly in Rio Grande rise, which could be a site for future mineral extraction of cobalt crusts, which could impact coral communities and their associated biodiversity if they are found there.

Suitable habitat for Octocorallia covered a broad latitudinal range that encompassed nearly the entire Brazilian continental margin, with large areas of highly suitable habitat in the Central, North and Northeast areas. In the North area (Amazon Basin), there was high predicted suitability for Octocorallia in the mesophotic region, which agrees with the many occurrence records (approximately 75%) that were between 50-150 m depth. Their distribution around this region has been recently corroborated by the observation of several important communities (Cordeiro et al., 2015; Moura et al., 2016). Even though there are no published records of octocorals in the South area and the Rio Grande Rise, where our models have shown potentially suitable conditions (Fig 2), several unpublished records from these areas validate our results (M.V. Kitahara and P.Y.G. Sumida pers. obs.). The wide distribution of Octocorallia was related with a wide environmental niche breadth, which covered 30% of the available environmental conditions of the Brazilian continental margin, suggesting that they may be more common than previously thought.

In contrast, Scleractinia had a far narrower habitat suitability distribution, mainly along the Central and South areas of the Brazilian continental margin, and a lower habitat suitability around the North-east. The deep sea in these three areas is dominated by the presence of Antarctic Intermediate Water (AIW) (Wilson et al., 2007), which has been found to be associated with several scleractinian species in this region between 550-1200 m depth (Viana et al., 1998; Sumida et al., 2004; Arantes et al., 2009). The broader habitat suitability distribution of Octocorallia compared to Scleractinia can be translated into a potentially higher tolerance to physical-chemical conditions in the environment by Octocorallia (e.g. mesophotic corals at shallower depths), which generally allows for a wider geographic distribution (Slatyer et al., 2013).

Substrate is a fundamental factor for the settlement of CWC and its availability strongly control their colonization. Nevertheless, the availability of this information is generally limited, particularly for big areas as the entire Brazilian continental margin. Therefore, the realized distribution of corals could be far smaller in area than the potential one we are presenting here (Guinotte and Davies, 2014; Anderson et al., 2016). CWC that settle in hard-bottom substrate are likely more restricted than soft-bottom substrate colonizing species. Then, the larger morphological variety of octocorals, which can present a peduncle for anchoring in mud and sand (order Pennatulacea), a basal disk for fixation in hard substrates, or a basal rootlike processes to anchor in sediment substrates

(Bayer, 1961), may allow then to inhabit both substrate types. Contrary to Octocorallia, most scleractinians are restricted to hard-substrate, but some species, such as the cup coral *Deltocyathus* genus inhabit soft substrates. For instance, octocorals have been observed colonizing shells and rock fragments due to the scarcity of common hard substrates in the Amazon Basin (Cordeiro et al., 2015). Whereas in the southeastern area (in Campos basin), the occurrence of diverse Octocorallia species indicated the presence of both hard and soft habitats along the continental slope (Arantes et al., 2009). Arantes et al. (2009) observed co-occurrence of octocorals of both type of substrates and scleractinians in the middle slope, which corroborates the observed overlap in their suitable distribution (Fig 3 a-i).

404

405

406

407

408

409

410

411

412

413

414

415

416

417

418 419

420

421

422

423

424

425

426

427

428

429

430

431

432

433

434

435

CST, depth, and temperature accounted for the highest contributions to corals suitability predictions and agree with findings from previous studies about CWC distributions (Davies et al, 2008; Dullo et al., 2008; Tittensor et al., 2009; Davies and Guinotte, 2011). CST and AST have been found to be strong predictors in many CWC species distribution models, mainly at global scales (Davies et al., 2008; Tittensor et al., 2009; Davies and Guinotte, 2011; Yesson et al., 2012) and in some specific regions, such as the Pacific Ocean (Anderson et al., 2016). POC is the main food source for many coldwater coral species (Kiriakoulakis et al., 2004; 2007), but in this study it was an important predictor only for S. variabilis. POC concentration was relatively low in many areas where corals were found, as has been observed in other regions, such as in the Northwestern Pacific (Guinotte and Davies, 2014). Nevertheless, these low values observed here could be due to the fact that POC was calculated as an annual mean and would underrepresent important seasonal pulses. For instance, increases in POC resulting from down-welling events or water movements due to internal waves are important for some coral species, such as L. pertusa (Davies et al., 2009; Purser et al., 2010; van Oevelen et al., 2016). Silicate environmental conditions have been indicated to have a negative relationship with L. pertusa global distribution (Davies et al., 2008), and a strong negative correlation with coral species richness (especially within the north-east Pacific) (Reyes Bonilla and Cruz Piñón, 2002). Low silicate concentration is associated with low primary productivity waters (Longhurst and Pauly, 1987). Here, silicate was an important factor to predict species suitability distribution. Silicate was related with depth and could be an indicator of productivity along the Brazilian continental margin that particularly differentiated the more productive conditions inhabited by Octocorallia compared with Scleractinia.

There were clear differences in environmental niche of the scleractinian species investigated in this study. Reef-forming species were found in conditions with higher silicate and depth but in a lower dissolved oxygen concentration range (a minimum of 4.5 ml 1⁻¹), AST, POC, temperature and regional flow conditions compared with non-reef-forming species. Non-reef-forming species niches were associated to a larger range of silicate conditions, regional flow and POC conditions (Fig. 2 and 4). These results suggest that non-reef-forming species are not limited by environmental conditions as the studied reef-forming species within the Brazilian continental margin. This is corroborated by their wide distribution in the neighbor Colombian Caribbean region between 10-153m and 70-520m, respectively (Santodomingo et al., 2013).

Based on the niche conservation theory ecological niches are thought to be more similar between close-related taxa (reviewed in Wiens and Grahan, 2005). Within both groups, reef forming and non-reef-forming species, there were significant niche similarities and differences that were not related with their phylogenetic proximity. For instance, *E. rostrata* and *M. oculata* are two reef-forming species that present similar environmental niches and belong to different clades of Scleractinia, i.e., the "Complex" and "Robust" clades, respectively (Stolarski et al., 2011). On the other hand, *E. rostrata* and *Deltocyathus* spp., a reef-forming and non-reef-forming species, respectively, are from the "Complex" clade but presented a non-similar environmental niche. This suggests that the differentiation between reef-forming and non-reef-forming species could imply a divergence in the environmental niche, which is likely independent from the evolutionary divergence of "Complex" and "Robust" clades. The diversity of niche relationships observed between the studied scleractinian species, with no pattern related with evolutionary relationships, reflects the complex and poorly understood evolution of Scleractinia.

L. pertusa, M. oculata and S. variabilis and E. rostrata are widely considered the main reef-forming species in the central and south Brazilian areas (Kitahara et al., 2009, Cavalcanti et al., 2017). In this study, we observed that E. rostrata had a predicted distribution that overlapped with M. oculata and S. variabilis in the South and Central area of Brazil, with all having significantly similar niche. This corroborates their role of reef-forming species in Brazilian waters. It is important to highlight that E. rostrata, as

well as *S. variabilis*, had a restricted environmental niche (due to inhabit a more restricted range of temperature, depth, POC, AST and regional flux). Thus, *E. rostrata* and *S. variabilis* niches were quite different to the other species niches, showing a non-similar niche with *L. pertusa* and *C. debilis*, and with *M. oculata*, respectively. Despite their restricted niche at regional scale, both species are known to be particularly abundant in Campos basin (Cavalcanti et al., 2017). *E. rostrata* and *S. variabilis* are more abundant in the South-west Pacific Ocean, and are infrequently observed in the North Atlantic (Davies and Guinotte, 2011; Roberts et al., 2006).

As discussed for Scleractinia and Octocoralia, substrate habitat type may determine the real distribution, inside the predicted potential distribution areas of the scleractinian species. All reef-forming species together with the non-reef-forming *C. debilis* inhabit hard-bottom substrate, whereas *Deltocyathus* spp. inhabit soft-bottom substrate. For instance, *D. italicus* and *Deltocyathus* sp., solitary species with unattached bases, were registered in both mid and lower slope in Campos basin (Arantes et al., 2009). These cup corals can also create large dense fields, as observed in La Foneca canyon by *Desmophyllum diantus* (Ayma et al., 2019; Lastras et al., 2019), providing hard substrata and increasing local biodiversity. This indicates that diverse kind of VME are likely distributed along the Brazilian continental margin. Particularly in the central and south areas, were a high number of species share habitat suitability (Fig 2 b - ii and iv).

Species niche properties as niche breadth are indicators of species sensitivity (Kotiaho et al., 2005; Thuiller et al., 2005) and generally, species with a restricted or smaller niche, have been shown to be more sensitive to the loss of habitat caused by disturbances such as those produced by climate change (e.g., fish: Munday, 2004; birds: Seaone and Carrascal, 2008). Given that *E. rostrata* and *S. variabilis* had smaller niches than other species in this study, they may be the most sensitive species to variations in environmental conditions. Conversely, those species with a wider environmental niche, such as *C. debilis*, *Deltocyathus* spp., *L. pertusa* and *M. oculata* may be less sensitive to environmental changes. Despite this assumption, some species could be overly susceptible to changes in one particular environmental factor. For instance, *C. debilis* is likely to be more sensitive to changes in the dissolved oxygen and silicate concentration than to other factors studied (Fig 4d). Specific biological traits, such as acclimatization or adaptive capacity will also influence the species response to environmental changes. For example, *L. pertusa* has a higher acclimatization capacity to lower temperature than *M*.

oculata (Naumann et al., 2014). However, *M. oculata* fossils indicate a wider tolerance to changes in environmental conditions than *L. pertusa* in the Gulf of Cádiz (Wienberg et al., 2009). Specific experimental research of organisms inhabiting different regions are fundamental to understanding their ecological niche, physiology and additional sources of uncertainty that might influence their survival under future environmental disturbances.

Approach limitations

Whilst habitat suitability modeling has been widely used to determine the potential distribution of deep-sea species (e.g., Guinotte et al., 2010; Davies and Guinotte, 2011; Tracey et al., 2011; Yesson et al., 2012), there are still limitations that should be considered during the modeling approach (Vierod et al., 2014, Anderson et al., 2016). For example, a regularly spaced sampling regime that covers the entirety of the environmental conditions observed in the region of interest is important (Hirzel and Guisan, 2002). Independent species presence and/or absence data is also an important aid for model validation (Anderson et al., 2016). However, deep-sea surveys with this characteristic are extremely limited due to high cost and significant logistical restrictions such as access to both ship-time and high-quality sampling equipment. These limitations lead to a disproportionate effect on sampling quality in some regions, particularly in areas such as the South Atlantic Ocean, where many countries have restricted access to ocean-going research vessels. In this study, the focus on the collection of new region-specific occurrences that were not present within international datasets led to substantial improvements in the quality and utility of predictions in this region. Nevertheless, future surveys must be carried out in order to validate the present predictions, principally in the North and Northeast areas for scleractinian and in the South area to octocorals.

It is essential to note that this study only presents suitable areas, which are statistically likely to contain species presences based upon the environmental data used in the models. There will be other variables or factors that were not included in the analysis which could influence these predictions, such as substrate availability and type. Hard substrate presence is highly variable over small spatial scales and is a strong constraining variable that limits the distribution of many coral species (Davies and Guinotte, 2011; Tracey et al., 2011; Guinotte and Davies, 2014; Mackay et al., 2014). For

example, suitable predicted areas for reef-forming species in the flat tops of some seamounts in the South Pacific, were dominated by sand, an unsuitable substrate for most stony coral species settlement (Anderson et al., 2016). Furthermore, the SRTM30 bathymetry data have shown to overestimate suitable area for some deep-sea corals (Marshall, 2011; Ross et al., 2015), particularly in regions were local bathymetric data does not exist (Anderson et al., 2016). Better local surveys and the collection of high-resolution bathymetric data will improve bathymetric representation. This may provide a representation of sea-bed physiographical features of importance for the presence of corals and provide the potential for the elucidation of substrate type, which will substantially improve regional and local habitat suitability models (e.g., Howell et al., 2011; Rengstorf et al., 2013; 2014; García-Alegre et al., 2014; Georgian et al., 2014).

545

546

547

548

549

550

551

552

553

554

555

556

557

558

559

560

561

562

563

564

565

566

534

535

536

537

538

539

540

541

542

543

544

Conclusions

The information presented in this study represents the first regional scale habitat suitability modelling effort for CWCs along the Brazilian margin. This study represents a fundamental step in better understanding the distribution of Brazilian CWCs and provides essential information to guide future surveys and conservations plans in the region. For instance, future surveys must be oriented to describe the presence of both, octocorals and scleractinians corals, to validate the predictions, mainly where suitability is observed with no presence records. Based upon the areas of predicted suitable habitats for CWC, we highlight the importance of management plans that combine the oil and gas exploration areas with conservation and mitigation of potential impacts to these communities in Campos Basin, Santos Basin, Vitoria-Trindade chain, Rio Grande rise and Pelotas Basin (South area). Particularly, the Rio Grande Rise area must be characterized in terms of biodiversity composition, since it contains cobalt crusts and a possible future extraction of minerals could impact coral communities that may be currently unknown. The broader habitat suitability distribution of Octocorallia compared to Scleractinia is related to a broader environmental niche breadth, likely due to the variety of physiological adaptations of this group. Non-reef-forming scleractinian species were less restricted by environmental conditions, when compared to reef-forming species, allowing then to potentially inhabit a broader area of the Brazilian continental margin. Most reef-forming species presented similar but not equivalent ecological niche, indicating that management planning, conservation efforts and cruise planning should

567	consider the species individual environmental requirements to be more efficient. For
568	instance, priority consideration may need to be given to S. variabilis and E. rostrata since
569	they had smaller niche breadth and may be more sensitive to changes in the environment.
570	
571	ACKNOWLEDGEMENTS
572	We acknowledge FUNDESPA (Fundação de estudos e pesquisas aquáticas) for funding
573	a MSc scholarship to R.V.B. PYGS benefitted from a CNPq Research Productivity
574	Grant 301089/2016-7 to whom he is grateful.

- 576 Anon. (2006). Programa REVIZEE Avaliação do Potencial Sustentável de Recursos
- 577 Vivos na Zona Econômica Exclusiva. Relatorio executivo 2006. Ministério do Meio
- Ambiente. Secretaria de Qualidade Ambiental nos Assentamentos Humanos,
- 579 Brasilia, 303 pp.
- 580 www.mma.gov.br/estructuras/revizee/_arquivos/rel_executivo_revizee.pdf
- 581 Aguirre-Gutiérrez, J., Serna-Chavez, H.M., Villalobos-Arambula, A.R., Pérez de la Rosa,
- J. a., Raes, N. (2015). Similar but not equivalent: ecological niche comparison across
- closely-related Mexican white pines. *Diversity and Distributions*, **21**, 245–257.
- Anderson, O.F., Guinotte, J.M., Rowden, A.A., Clark, M.R., Mormede, S., Davies, A.J.,
- Bowden, D.A. (2016). Field validation of habitat suitability models for vulnerable
- marine ecosystems in the South Pacific Ocean: Implications for the use of broad-
- scale models in fisheries management. *Ocean Costal Management*, **120**, 110–126.
- Arantes, R.C.M., Castro, C.B., Pires, D.O., Seoane, J.C.S. (2009). Depth and water mass
- zonation and species associations of cold-water octocoral and stony coral
- 590 communities in the southwestern Atlantic. Marine Ecology Progress Series, 397,
- 591 71–79.
- Barve, N., Barve, V., Jiménez-Valverde, A., Lira-Noriega, A., Maher, S.P., Peterson,
- 593 A.T., Soberón, J., Villalobos, F. (2011). The crucial role of the accessible area in
- 594 ecological niche modeling and species distribution modeling. *Ecological Modelling*.
- **222**, 1810–1819.
- Bayer, F.M. (1961). The shallow water Octocorallia of the West Indian region. Martinus
- Nijhoff, The Hague.
- Becker, J.J., Sandwell, D.T., Smith, W.H.F., Braud, J., Binder, B., Depner, J., Fabre, D.,
- Factor, J., Ingalls, S., Kim, S.H. (2009). Global Bathymetry and Elevation Data at
- 30 Arc Seconds Resolution: SRTM30_PLUS. *Marine Geodesy*, **32**, 355–371.
- 601 Bernardino, A.F. and Sumida, P.Y.G. (2017). Deep risks from offshore development.
- 602 Science, **358** (6361), 312.
- Broennimann, O., Fitzpatrick, M.C., Pearman, P.B., Petitpierre, B., Pellissier, L., Yoccoz,
- N.G., Thuiller, W., Fortin, M.J., Randin, C., Zimmermann, N.E., Graham, C.H.,
- 605 Guisan, A. (2012). Measuring ecological niche overlap from occurrence and spatial
- environmental data. Global Ecology and Biogeography, **21**, 481–497.
- Broennimann, O., Di Cola, V., Guisan, A. Package ecospat. R Package version 2.1.1
- 608 (2016)
- Buhl-Mortensen, L., Vanreusel, A., Gooday, A.J., Levin, L. a., Priede, I.G., Buhl-
- Mortensen, P., Gheerardyn, H., King, N.J., Raes, M. (2010). Biological structures as
- a source of habitat heterogeneity and biodiversity on the deep ocean margins. *Marine*
- 612 *Ecology*, **31**, 21–50.

- 613 Buhl-Mortensen, L., Ellingsen, K. E., Buhl-Mortensen, P., Skaar, K. L., and Gonzalez-
- Mirelis, G. (2016). Trawling disturbance on megabenthos and sediment in the
- Barents Sea: chronic effects on density, diversity, and composition. ICES Journal of
- 616 *Marine Science*, **73**, 98–114.
- Buhl-Mortensen, P. (2017). Coral reefs in the Southern Barents Sea: habitat description and the effects of bottom fishing. *Marine Biological Research*, **13**, 1027–1040.
- 619 Cairns, S.D. (2007). Deep-water corals: an overview with special reference to diversity
- and distribution of deep-water scleractinian corals. Bulletin of Marine Science, 81,
- 621 311–322.
- 622 Cairns, S.D. (1995). The marine fauna of New Zealand: Scleractinia (Cnidaria:
- Anthozoa). New Zealand Oceanographic Institute Memoirs, 103, 1–210
- 624 Castro, C.B., Pires, D.O., Medeiros, M.S., Loiola, L.L., Arantes, R.C.M., Thiago, C.M.,
- Berman, E. (2006). Cnidaria. In: Lavrado HP, Ignacio BL (eds) Biodiversidade
- 626 bêntica da costa central da Zona Econômica Exclusiva Brasileira. Museu Nacional,
- 627 Rio de Janeiro, Livros, 14, 147–192.
- 628 Cavalcanti, G.H., Arantes, R.C.M., da Costa Falcão A.P., Curbelo-Fernandez, M.P., da
- 629 Silva Silveira M.A., Politano A.T., Viana A.R., Hercos C.M. & dos Santos Brasil
- 630 A.C. (2017). Ecossistemas de corais de águas profundas da Bacia de Campos. In:
- 631 Co-munidades Demersais e Bioconstrutores Caracterização Ambiental Regional
- Da Bacia de Campos, Atlântico Sudoeste. Elsevier.
- 633 Cordeiro, R.T.S., Neves, B.M., Rosa-Filho, J.S., Pérez, C.D. (2015). Mesophotic coral
- ecosystems occur offshore and north of the Amazon River. Bulletin of Marine
- 635 *Science*, **91**, 491–510.
- 636 Cordes, E.E., Jones, D.O.B., Schlacher, T.A., Amon, D.J., Bernardino, A.F., Brooke, S.,
- 637 Carney, R., DeLeo, D.M., Dunlop, K.M., Escobar-Briones, E.G., Gates, A.R.,
- Génio, L., Gobin, J., Henry, L.-A., Herrera, S., Hoyt, S., Joye, M., Kark, S., Mestre,
- 639 N.C., Metaxas, A., Pfeifer, S., Sink, K., Sweetman, A.K., Witte, U. (2016).
- Environmental impacts of the deep-water oil and gas industry: a review to guide
- management strategies. Frontiers in Environmental Science, 4.
- Davies, A.J., Roberts, J.M., Hall-Spencer, J. (2007). Preserving deep-sea natural heritage:
- emerging issues in offshore conservation and management. Biological
- 644 *Conservation*, **138**, 299–312.
- Davies, A.J., Duineveld, G., Lavaleye, M., Bergman, M.J., van Haren, H., Roberts, J.M.
- 646 (2009). Downwelling and deep-water bottom currents as food supply mechanisms
- to the cold-water coral Lophelia pertusa (Scleractinia) at the Mingulay Reef
- 648 Complex. *Limnology and Oceanography*, **54**, 620–629.
- Davies, A.J., Wisshak, M., Orr, J.C., Roberts, J.M. (2008). Predicting suitable habitat for
- 650 the cold-water coral Lophelia pertusa (Scleractinia). Deep-Sea Research Part I –
- *Oceanographic Research Papers*, **55**, 1048–1062.

- Davies, A.J. and Guinotte, J.M. (2011). Global habitat suitability for framework-forming cold-water corals. *PLoS One*, **6**, e18483. doi:10.1371/journal.pone.0018483
- Dullo, W.C., Flogel, S., Ruggeberg, A. (2008). Cold-water coral growth in relation to the
- 655 hydrography of the Celtic and Nordic European continental margin. *Marine Ecology*
- 656 *Progress Series*, **371**, 165–176
- Fisher, C.R., Hsing, P.-Y., Kaiser, C.L., Yoerger, D.R., Roberts, H.H., Shedd, W.W.,
- 658 Cordes, E.E., Shank, T.M., Berlet, S.P., Saunders, M.G., Larcom, E.A., Brooks, J.M.
- 659 (2014). Footprint of Deepwater Horizon blowout impact to deep-water coral
- 660 communities. Proceedings of the National Academy of Sciences, 111, 11744–
- 661 11749.Freiwald, A., Fosså, J.H., Anthony, G., Tony, K., J Murray, R. (2004). Cold-
- water coral reefs Out of sight no longer out of mind Cold-water coral reefs.
- 663 Cambridge, UK.
- Fosså, J. H., Mortensen, P. B., Furevik, D. M. (2002). The deep-water coral Lophelia
- pertusa in Norwegian waters: distribution and fishery impacts. *Hydrobiologia*, **471**,
- 666 1–12.
- 667 García-Alegre, A., Sancheza, F., Gomez-Ballesteros, M., Hinzc, H., Serranoa, A., Parra,
- S. (2014). Modelling and mapping the local distribution of representative species on
- the Le Danois bank, El Cachucho marine protected area (Cantabrian sea). *Deep-sea*
- *Research Part II: Topical Studies in Oceanography*, **106**, 151e164.
- Gaston, K.J., Blackburn, T.M., Lawton, J.H. (1997). Interspecific abundance range size
- 672 relationships: an appraisal of mechanisms. *Journal of Animal Ecology*, **66**, 579–601.
- 673 Georgian, S.E., Shedd, W., Cordes, E.E. (2014). High-resolution ecological niche
- 674 modelling of the cold-water coral *Lophelia pertusa* in the Gulf of Mexico. *Marine*
- 675 *Ecology Progress Series*, **506**, 145–161.
- 676 Girard, F. and Fisher, C.R. (2018). Long-term impact of the Deepwater Horizon oil spill
- on deep-sea corals detected after seven years of monitoring. Biological
- 678 *Conservation*, **225**, 117–127.
- 679 Gori, A., Orejas, C., Madurell, T., Bramanti, L., Martins, M., Quintanilla, E., Marti-Puig,
- 680 P., Lo Iacono, C., Puig, P., Requena, S., Greenacre, M., Gili, J.M. (2013).
- Bathymetrical distribution and size structure of cold-water coral populations in the
- 682 Cap de Creus and Lacaze-Duthiers canyons (northwestern Mediterranean).
- 683 *Biogeosciences*, **10**, 2049–2060.
- 684 Guinotte, J.M. and Davies, A.J. (2014). Predicted deep-sea coral habitat suitability for the
- 685 U.S. West Coast. *PLoS One*, **9** (4), e93918.
- 686 Hall-Spencer J., Allain V., Helge Fossa J.H. (2002). Trawling damage to Northeast
- Atlantic ancient coral reefs. *Proceedings of the Rollas Society of London* B, **269**, 507–
- 688 511.
- Hirzel, A. and Guisan, A. (2002). Which is the optimal sampling strategy for habitat
- suitability modelling. *Ecolical Modelling*, **157**, 331–341.

- Henry, L.-A., Davies, A.J., Murray Roberts, J. (2009). Beta diversity of cold-water coral
- 692 reef communities off western Scotland. Coral Reefs, 29, 427–436.
- 693 doi:10.1007/s00338-009-0577-6
- 694 Henry, L.A. and Roberts, J.M. (2017) Global Biodiversity in Cold-Water Coral Reef
- 695 Ecosystems. In: Rossi S., Bramanti L., Gori A., Orejas C. (eds) Marine Animal
- 696 Forests. Springer, Cham
- 697 Howell, K.L., Holt, R., Endrino, I.P., Stewart, H. (2011). When the species is also a
- habitat: comparing the predictively modelled distributions of *Lophelia pertusa* and
- the reef habitat it forms. *Biological Conservation*, **144** (11), 2656–2665.
- 700 Huvenne, V.A.I., Betta, B.J., Massona, D.G., Le Bas, T.P., Wheeler, A.J. (2016).
- Effectiveness of a deep-sea cold-water coral Marine Protected Area, following eight
- years of fisheries closure. *Biological Conservation*, **200**, 60–69.
- 703 Jennes, J. (2013). DEM Surface Tools.
- http://www.jennessent.com/arcgis/surface_area.htm
- Jiménez-Valverde, A. and Lobo, J.M. (2007). Threshold criteria for conversion of
- 706 probability of species presence to either-or presence-absence. Acta Oecologica, 31,
- 707 361–369.
- Kiriakoulakis, K., Bett, B.J., White, M., Wolff, G. (2004). Organic biogeochemistry of
- 709 the Darwin Mounds, a deep-water coral ecosystem, of the NE Atlantic. *Deep-Sea*
- 710 Research Part I Oceanographic Research Papers, **51**, 1937–1954.
- 711 Kiriakoulakis, K., Freiwald, A., Fisher, E., Wolff, G.A. (2007). Organic matter quality
- 712 and supply to deep-water coral/mound systems of the NW European Continental
- 713 Margin. International Journal of Earth Sciences, **96**, 159–170.
- 714 Kitahara, M.V. (2007). Species richness and distribution of azooxanthellate Scleractinia
- 715 in Brazil. *Bulletin of Marine Science* **81**(3), 497–518.
- 716 Kitahara, M.V. (2009). The deep-sea demersal fisheries and the azooxanthellate corals
- from southern Brazil. *Biota Neotropica*, **9**, 1–10.
- 718 Kotiaho, J.S., Kaitala, V., Komonen, A., Päivinen, J. (2005). Predicting the risk of
- 719 extinction from shared ecological characteristics. *Proceedings of the National*
- 720 Academy of Sciences, **102** (6), 1963-1967; DOI: 10.1073/pnas.0406718102
- 721 Leibold, M.A., Urban, M.C., De Meester, L., Klausmeier, C.A. (2019). Joost
- 722 Vanoverbeke. Proceedings of the National Academy of Sciences, 116 (7), 2612-
- 723 2617. DOI: 10.1073/pnas.1808615116
- 724 Lesica, P. and Allendorf, F.W. (1995). When are peripheral populations valuable for
- 725 conservation? *Conservation Biology*, **9**, 753–760.
- Liu, C., White, M., Newell, G. (2013). Selecting thresholds for the prediction of species
- occurrence with presence-only data. *Journal of Biogeography*, **40**, 778–789.

- Longhurst, A.R. and Pauly, D. (1987). Ecology of Tropical Oceans. Academic Press, San
- 729 Diego, 407 pp.
- Lutz, M.J., Caldeira, K., Dunbar, R.B., Behrenfeld, M.J. (2007). Seasonal rhythms of net
- primary production and particulate organic carbon flux to depth describe the
- efficiency of biological pump in the global ocean. Journal of Geophysical Research
- 733 in Oceanography, **112**, 1–26.
- 734 Mackay, K.A., Rowden, A.A., Bostock, H.C., Tracey, D.M. (2014). Revisiting Squires'
- coral Coppice, Campbell plateau, New Zealand. New Zealand Journal of Marine
- 736 and Freshwater Research, **48** (4), 507–523.
- 737 Marshall, C., (2011). Species distribution modelling to support marine conservation
- 738 planning. PhD thesis, University of Plymouth. Available:
- http://pearl.plymouth.ac.uk/handle/10026.1/1176
- 740 McCormack, J.E., Zellmer, A.J., Knowles, L.L. (2010). Does niche divergence
- 741 accompany allopatric divergence in Aphelocoma jays as predicted under ecological
- speciation? Insights from tests with niche models. *Evolution*, **64**, 1231–1244.
- 743 Miller, K.J. and Gunasekera, R.M. (2017). A comparison of genetic connectivity in two
- deep sea corals to examine whether seamounts are isolated islands or stepping stones
- for dispersal. *Scientific Reports*, 7, 46103.
- Meirelles, P.M., Amado-Filho, G.M., Pereira-Filho, G.H., Pinheiro, H.T., de Moura, R.L.,
- Joyeux, J.C., Mazzei, E.F., Bastos, A.C., Edwards, R.A., Dinsdale, E., Paranhos, R.,
- Santos, E.O., Iida, T., Gotoh, K., Nakamura, S., Sawabe, T., Rezende, C.E., Gadelha,
- Jr L.M.R., Francini-Filho, R.B., Thompson, C., Thompson, F.L. (2015). Baseline
- 750 Assessment of Mesophotic Reefs of the Vitória-Trindade Seamount Chain Based on
- Water Quality, Microbial Diversity, Benthic Cover and Fish Biomass Data. *PloS*
- 752 *One* **10**(6), e0130084.
- 753 Moura, R.L., Amado-Filho, G.M., Moraes, F.C., Brasileiro, P.S., Salomon, P.S.,
- 754 Mahiques, M.M., Bastos, A.C., Almeida, M.G., Silva, J.M., Araujo, B.F., Brito, F.P.,
- Rangel, T.P., Oliveira, B.C. V., Bahia, R.G., Paranhos, R.P., Dias, R.J.S., Siegle, E.,
- Figueiredo, A.G., Pereira, R.C., Leal, C. V, Hajdu, E., Asp, N.E., Gregoracci, G.B.,
- Neumann-Leitao, S., Yager, P.L., Francini-Filho, R.B., Froes, A., Campeao, M.,
- 758 Silva, B.S., Moreira, A.P.B., Oliveira, L., Soares, A.C., Araujo, L., Oliveira, N.L.,
- 759 Teixeira, J.B., Valle, R.A.B., Thompson, C.C., Rezende, C.E., Thompson, F.L.
- 760 (2016). An extensive reef system at the Amazon River mouth. *Science Advances*, **2**,
- 761 e1501252-e1501252.
- Morato, T., Watson, R., Pitcher, T. J., Pauly, D. (2006). Fishing down the deep. Fish and
- 763 *Fisheries*, **7**, 24–34.
- Munday, P.L., (2004). Habitat loss, resource specialization and extintion on coral reefs.
- 765 *Global Change Biology*, **10**, 1642–1647.
- Murphy, H.T. and Lovett-Doust, J. (2007). Accounting for Regional Niche Variation in
- Habitat Suitability Models. *Oikos*, **116**, 99–110.

- Naumann, M.S., Orejas, C., Ferrier-Pagès, C. (2014). Species-specific physiological
- response by the cold-water corals Lophelia pertusa and Madrepora oculata to
- variations within their natural temperature range. Deep-Sea Research Part II Topical
- 771 Studies in Oceanography, **99**, 36–41.
- Orejas, C., Gori, A., Lo Iacono, C., Puig, P., Gili, J.M., Dale, M.R.T. (2009). Cold-water
- 773 corals in the Cap de Creus canyon, northwestern Mediterranean: Spatial distribution,
- density and anthropogenic impact. *Marine Ecology Progress Series*, **397**, 37–51.
- Orr, J.C., Fabry, V.J., Aumont, O., Bopp, L., Doney, S.C., Feely, R. a, Gnanadesikan, A.,
- Gruber, N., Ishida, A., Joos, F., Key, R.M., Lindsay, K., Maier-Reimer, E., Matear,
- R., Monfray, P., Mouchet, A., Najjar, R.G., Plattner, G.-K., Rodgers, K.B., Sabine,
- 778 C.L., Sarmiento, J.L., Schlitzer, R., Slater, R.D., Totterdell, I.J., Weirig, M.-F.,
- Yamanaka, Y., Yool, A. (2005). Anthropogenic ocean acidification over the twenty-
- first century and its impact on calcifying organisms. *Nature*, **437**, 681–6.
- Osborne, P.E. and Suarez-Seoane, S. (2002). Should data be partitioned spatially before
- building large-scale distribution models? . *Ecological Modelling*, **157**, 249–259.
- Perez, J.A.A., Wahrlich, R., Pezzuto, P.R. (2009). Chartered trawling on the Brazilian slope. *Marine Fisheries Review*, **71**(2), 24–36.
- Phillips, S.J., Anderson, R.P., Schapire, R.E. (2006). Maximum entropy modeling of species geographic distributions. *Ecological Modelling*, **190**, 231–259.
- Phillips, S.J., Dudík, M., Elith, J., Graham, C.H., Lehmann, A., Leathwick, J., Ferrier, S.
- 788 (2009). Sample selection bias and presence-only distribution models: Implications
- for background and pseudo-absence data. *Ecological Applications*, **19**, 181–197.
- 790 Pianka, E.R. (1988). Evolutionary ecology. Harper and Row.
- 791 Pinheiro, H.T., Mazzei, E., Moura, R.L., Amado Filho, G.M., Carvalho-Filho, A., Braga,
- A.C., Costa, P.A.S., Ferreira, B.P., Ferreira, C.E.L., Floeter, S.R., Francini-Filho,
- R.B., Gasparini, J.L., Macieira, R.M., Martins, A.S., Olavo, G., Pimentel, C.R.,
- Rocha, L.A., Sazima, I., Simon, T., Teixeira, J.B., Xavier, L.B., Joyeux, J.C. (2015).
- 795 Fish Biodiversity of the Vitória-Trindade Seamount Chain, Southwestern Atlantic:
- 796 An Updated Database. *Plos one*, **10**(3), e0118180.
- Pires, D.O. (2007). The azooxanthellate coral fauna of Brazil, in: George, R.Y., Cairns,
- 798 S.D. (Eds.), Conservations and Adaptative Management of Seamount and Deep-Sea
- 799 Coral Ecosystems. Rosenstiel School of Marine and Atmospheric Science,
- 800 University of Miami, 265–272.
- 801 Port, D., Alvarez Perez, J.A., Thadeu de Menezes, J. (2016). The evolution of the
- industrial trawl fishery footprint off southeastern and southern Brazil. Latin
- american journal of aquatic research, **44**, 908–925.
- 804 Purser, A., Larsson, A.I., Thomsen, L., van Oevelen, D. (2010). The influence of flow
- velocity and food concentration on Lophelia pertusa (Scleractinia) zooplankton
- capture rates. *Journal of Expiremntal Marine Biology and Ecology*, **395**, 55–62

- 807 Reed, J.K., Koening C.C., Shepard A.N. (2007). Impacts of bottom trawling on a deep-
- water Oculina coral ecosystem off Florida. Bulletim of Marine Science, 81, 481–
- 809 496.
- Rengstorf, A.M., Yesson, C., Brown, C., Grehan, A.J. (2013). High-resolution habitat
- suitability modelling can improve conservation of vulnerable marine ecosystems in
- the deep sea. *Journal of Biogeography*, **40**, 1702–1714.
- Rengstorf, A., Mohn, M., Brown, C., Wisz, M.S., Grehan, A.J. (2014). Predicting the
- distribution of deep-sea vulnerable marine ecosystems using high-resolution data:
- considerations and novel approaches. *Deep Sea Research*, **93**, 72–82.
- Reyes Bonilla, H.R. and Cruz Piñón, G.C. (2002). Influence of temperature and nutrients
- on species richness of deep water corals from the western coast of the Americas.
- 818 *Hydrobiologia*, **471**, 35–41.
- 819 Reveillaud, J., Freiwald, A., Van Rooij, D., Le Guilloux, E., Altuna, A., Foubert, A.,
- 820 Vanreusel, A., Olu-Le Roy, K., Henriet, J.P. (2008). The distribution of scleractinian
- corals in the Bay of Biscay, NE Atlantic. *Facies*, **54**, 317–331.
- Roberts, J.M., Wheeler, A.J., Freiwald, A. (2006). Reefs of the deep: The biology and
- geology of cold-water coral ecosystems. *Science*, **312**, 543–547.
- Roberts, J.M., Wheeler, A., Freiwald, A., Cairns, S. (2009). Cold-Water Corals: The
- Biology and Geology of Deep-Sea Coral Habitats, 1st edn. Cambridge University
- Press, New York.
- 827 Ross, L.K., Ross, R.E., Stewart, H. a., Howell, K.L. (2015). The influence of data
- 828 resolution on predicted distribution and estimates of extent of current protection of
- three "listed" deep-sea habitats. *PLoS One*, **10**, 1–19.
- 830 Santodomingo, N., Reyes, J., Flórez, P., Chacón-Gómez, I.C., van Ofwegen, L.P.,
- Hoeksema, B.W. (2013). Diversity and distribution of azooxanthellate corals in the
- 832 Colombian Caribbean. *Marine Biodiversity*, **43**, 7–22.
- 833 Schoener, T.W. (1970). Nonsynchronous spatial overlap of lizards in patchy habitats.
- 834 *Ecology*, **51**, 408.
- Seaone, J. and Carrascal, L.M. (2008). Intespecific differences in population trends of
- 836 Spanish birds are related to habitat and climate preferences. Global Ecology and
- 837 *Biogeography*, **17**, 111–121.
- 838 Slatyer, R.A., Hirst, M., Sexton, J.P. (2013). Niche breadth predicts geographical range
- size: A general ecological pattern. *Ecology Letters*, 16, 1104–1114.
- 840 Stolarski, J., Kitahara, M.V., Miller, D.J., Cairns, S.D., Mazur, M., Meibom, A. (2011).
- The ancient evolutionary origins of Scleractinia revealed by azooxanthellate corals.
- 842 *BMC Evolutionary Biology*, **11**, 316. https://doi.org/10.1186/1471-2148-11-316

- 843 Sumida, P.Y.G., Yoshinaga, M.Y., Madureira, L.A.S.P., Hovland, M. (2004). Seabed
- 844 pockmarks associated with deepwater corals off SE Brazilian continental slope,
- 845 Santos Basin. *Marine Geology*, **207**, 159–167.
- Thuiller, W., Lavorel, S., Araújo, M.B., Sykes, M.T., Prentice, I.C. (2005). Climate
- change threats to plant diversity in Europe. *Proceedings of the National Academy of*
- 848 Sciences, **102** (23), 8245–8250; DOI: 10.1073/pnas.0409902102
- Tittensor, D.P., Baco, A.R., Brewin, P.E., Clark, M.R., Consalvey, M., Hall-Spencer, J.,
- Rowden, A. a., Schlacher, T., Stocks, K.I., Rogers, A.D. (2009). Predicting global
- habitat suitability for stony corals on seamounts. *Journal of Biogeography*, **36**,
- 852 1111–1128.
- 853 Tracey, D.M., Rowden, A.A., Mackay, K.A., Compton, T. (2011). Habitat-forming cold-
- water corals show affinity for seamounts in the New Zealand region. Marine
- 855 Ecology Progress Series, **430**, 1–22.
- 856 Thurber, A.R., Sweetman, A.K., Narayamaswamy, B.E., Jones, D.O.B., Ingels, J. and
- Hansman, R.L. (2014): Ecosystem function and services provided by the deep sea.
- 858 *Biogeosciences*, **11**, 3941-3963. doi:10.5194/bg-11-3941-2014
- van Oevelen, D., Mueller, C.E., Lundälv, T., Middelburg, J.J. (2016). Food selectivity
- 860 and processing by the cold-water coral Lophelia pertusa. Biogeosciences
- 861 *Discussions*, 1–17.
- Vertino, A., Savini, A., Rosso, A., Di Geronimo, I., Mastrototaro, F., Sanfilippo, R., Gay,
- 863 G., Etiope, G. (2010). Benthic habitat characterization and distribution from two
- representative sites of the deep-water SML Coral Province (Mediterranean). *Deep-*
- Sea Research Part II Topical Studies in Oceanography, **57**, 380–396.
- Viana, A.R., Faugères, J.C., Kowsmann, R.O., Lima, J.A.M., Caddah, L.F.G. & Rizzo,
- J.G. (1998). Hydrology, morphology and sedimentology of the Campos continental
- margin, offshore Brazil. Sedimentary Geology, **115**, 133–157.
- Wiens, J.J. and Grahan, C.H. (2005). Niche Conservatism: Integrating Evolution,
- 870 Ecology and Conservation Biology. Annual Review in Ecology, Evolution and
- 871 Systematics, **36**, 519–39.
- 872 Vierod, A.D.T., Guinotte, J.M., Davies, A.J. (2014). Predicting the distribution of
- vulnerable marine ecosystems in the deep sea using presence-background models.
- Deep Sea Research Part II: Topical Studies in Oceanography, **99**, 6–18.
- Watling, L. (2013). Deep-sea trawling must be banned. *Nature*, **501**, 7.
- Warren, D.L., Glor, R.E., Turelli, M. (2008). Environmental niche equivalency versus
- 877 conservatism: Quantitative approaches to niche evolution. Evolution (N. Y), 62,
- 878 2868–2883.
- Wienberg, C., Hebbeln, D., Fink, H. G., Mienis, F., Dorschel, B., Vertino, A., López
- 880 Correa, M., Freiwald, A. (2009). Scleractinian cold-water corals in the Gulf of Cádiz

881 882	– First clues about their spatial and temporal distribution. <i>Deep-Sea Research I</i> , 56 , 1873–1893.
883 884 885	Wilson, M.F.J., O'Connell, B., Brown, C., Guinan, J.C., Grehan, A.J. (2007). Multiscale Terrain Analysis of Multibeam Bathymetry Data for Habitat Mapping on the Continental Slope. <i>Marine Geodesy</i> , 30 , 3–35.
886 887 888	Yesson, C., Taylor, M.L., Tittensor, D.P., Davies, A.J., Guinotte, J., Baco, A., Black, J., Hall-Spencer, J.M., Rogers, A.D. (2012). Global habitat suitability of cold-water octocorals. <i>Journal of Biogeogrphy</i> , 39 , 1278–1292.
889 890 891	Zhu, G.P., Li, H.Q.L., Zhao, Man, L., Liu, Q. (2016). Mapping the ecological dimensions and potential distributions of endangered relic shrubs in western Ordos biodiversity center. <i>Scientific Reports</i> , 6 , 26268. DOI: 10.1038/srep26268
892	
893	

897

Figure 1. (a) Overview of the study area localization. (b) The Brazilian continental

896 margin with the CWC presence points of Octocorallia and Scleractinia (light blue and

light grey, respectively), in the focal areas used in the present study. The boundaries of

the Brazilian EEZ along the Brazilian coast are represented by the grey line.

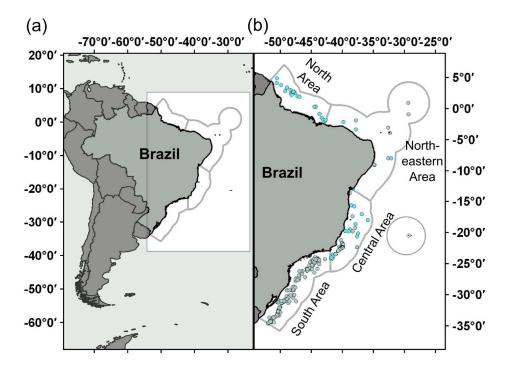
- Figure 2. Kernel density curves of the environmental conditions occupied by corals from
- 900 the Brazilian continental margin. Octocorallia (dotted line) and Scleractinia (continuous
- 901 line) are shown to the left of the figure, and Cladocora debilis (black dotted line),
- 902 Deltocyathus spp. (yellow dotted line), Enallopsammia rostrata (red line), Lophelia
- 903 pertusa (dark green line), Madrepora oculata (grey line), and Solenosmilia variabilis
- 904 (blue line), to the right. Carbonate condition represent aragonite saturation state (Ω) for
- 905 Scleractinia and scleractinian species, and calcite saturation state for Octocorallia.

906

- 907 **Figure 3.** Potential distribution areas and the overlap between the different taxa. A)
- 908 Octocorallia (light blue) and Scleractinia group (blue) with their overlapped area (marine
- blue). Main overlapping areas: Central area, Rio Grande rise, South area; B) Scleractinian
- 910 species (Cladocora debilis, Deltocyathus spp., Enallopsammia rostrata, Lophelia
- 911 pertusa, Madrepora oculata and Solenosmilia variabilis) overlap, showed as the number
- of species potentially distributed in the same area, along the Brazilian continental margin.
- Areas with higher number of species potentially distributed there: north of the Northeast
- score in front of the Rio Grande do Norte state, ii) east slope of the Northeast area in front
- 915 of Bahia state, Central area, including the margins of submersed islands of the Vitoria-
- 916 Trindade chain, South area, from Cape of São Tomé to 30° S in Rio Grande do Sul state,
- 917 and Rio Grande rise, in Southwestern Atlantic International waters. Potential distribution
- areas are represented with the maximum sensitivity plus specificity test threshold.

- 920 **Figure 4.** Ecological niche of the cold-water coral species studied in the environmental
- 921 space produced by the principal component analysis method and the variables
- ontribution for loading their two principal components (PC) (c). The results represent
- 923 the niche of the species in the two main axes determining different environmental
- ondition. The grey to black shading represents the grid cell Kernel density of the species
- occurrences, black being the highest density. Dashed lines represent the 50% of the
- 926 available environmental conditions in the Brazilian continental margin, and the solid line

represent the 100%. Red arrows connect density center of the species niche to the density center of Scleractinia and illustrate their differences. In (c), POC in abbreviation for particulate organic carbon and AST, aragonite saturation state.



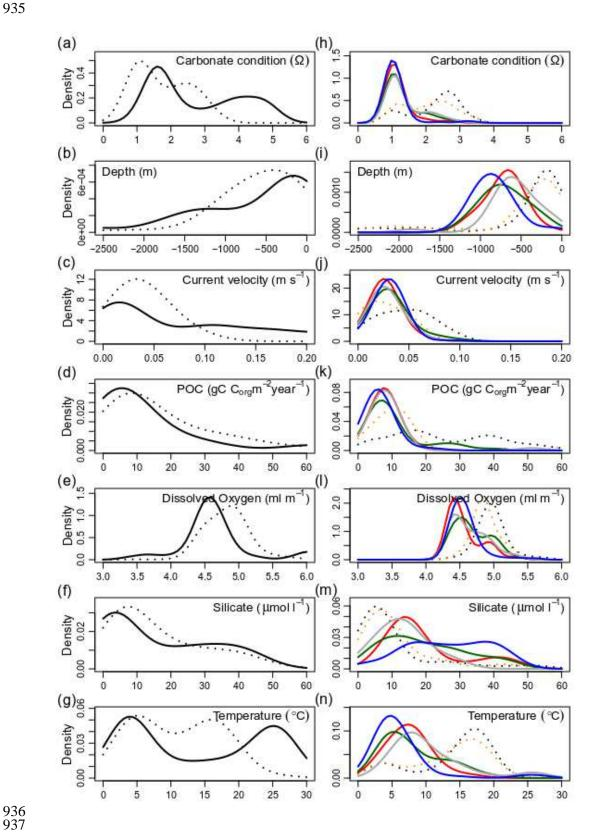


Figure 3

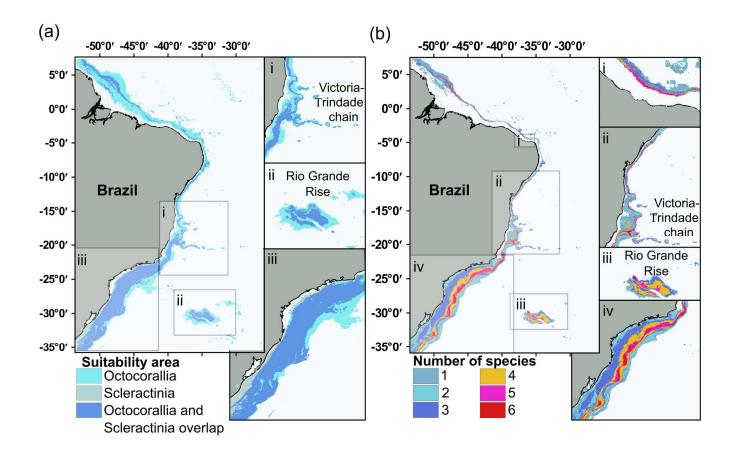


Figure 4

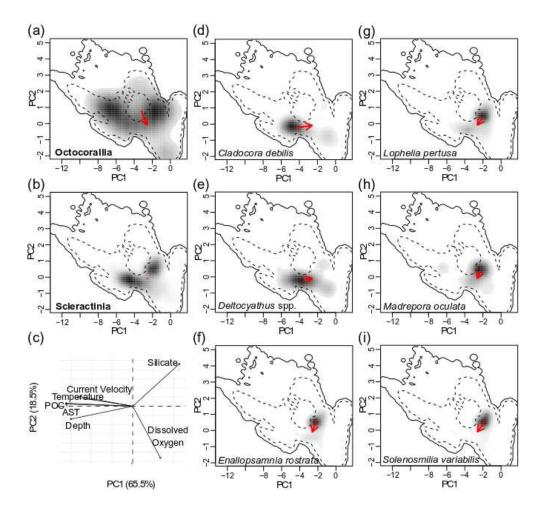


Table 1. Number of occurrence records of azooxanthellate corals from the Brazilian continental margin and slope, including historical records from published sources (see references in supplementary Table 1) and new scleractinian records from Cavalcanti et al. (2017), and the filtered total number of records (with one record for analysis cell) that were used to model habitat suitability.

Taxonomic group	Historical records	New records	Total records used in models
Order Scleractinia	396	1147	259
Subclass Octocorallia	151		60
Species			
Cladocora debilis	57		54
Deltocyathus spp.	36		33
Enallopsammia rostrata	8	222	33
Lophelia pertusa	77	342	75
Madrepora oculata	21	97	29
Solenosmilia variabilis	26	486	72

Table 2. Environmental variables used to the variables selection divided in seven categories: carbonate variables (CARB), bathymetric variables (BATH), hydrodynamic variables (HYDRO), productivity variables (PROD), oxygen variables (OXY), chemical variables (CHEM), and temperature (TEMP).

	VARIABLE	NAME	REFERENCE	UNIT
	Aragonite saturation	arag_orr	Orr et al. (2005)	Ω ARAG
CARB	state			
	Aragonite saturation	arag_stein	Steinacher et al.	Ω arag
	state		(2009)	
	Calcite saturation state	cal_orr	Orr et al. (2005)	Ω calc
	Calcite saturation state	cal_stein	Steinacher et al.(2009)	$\Omega_{ m CALC}$
	Aspect	aspect	Jenness (2013)	degrees
	Aspect- Eastness	eastness	Wilson et al. (2007)	-
	Aspect- Northness	northeness	Wilson et al. (2007)	-
	Curvature - Plan	plancurve	Jenness (2013)	-
D	Curvature - Profile	profilecurve	Jenness (2013)	-
BATH	Curvature - Tangential	tangcurv	Jenness (2013)	-
	Roughness	roughness	Wilson et al. (2007)	-
	Rugosity	rugosity	Jenness (2013)	-
	Slope	slope	Jenness (2013)	degrees
	Bathymetry	srtm30	Becker et al. (2009)	m
	Terrain Ruggedness	tpi	Wilson et al. (2007)	-
	Index			
	Topographic Position	tri	Wilson et al. (2007)	-
HYDDO	Index	fl	Contan at al. (2005)	m s ⁻¹
HYDRO	Current velocity Vertical current	regfl	Carton et al. (2005)	m s ⁻¹
	Vertical current velocity	verfl	Carton et al. (2005)	III S
	Seasonal variation	lutzs	Lutzs et al. (2007)	
	index	Tutes	Eut25 et ul. (2007)	
	Primary productivity	modismax	NASA Ocean Color	g C m ⁻² y ⁻¹
PROD	(maximum)			8 - 1
	Primary productivity	modismean	NASA Ocean Color	g C m ⁻² y ⁻¹
	(mean)			
	Primary productivity	modismin	NASA Ocean Color	g C m ⁻² y ⁻¹
	(minimun)			
	Particulate Organic	poc	Lutz et al. (2007)	$g C_{org} m^{-2} y^1$
	carbon			2 1
	Primary Productivity	vgpmean		g C m ⁻² y ⁻¹
	(Vertically generalised		Falkowski (1997)	
OXXX	productivity model)		C : + 1 (2006)	1.0
OXY	Apparent oxygen utilisation	oaxu	Garcia et al. (2006)	$mol O_2$
	D	nove	Garcia et al. (2006)	% O ₂
	saturation oxygen	poxs	Gaicia et al. (2000)	70 O ₂
	Dissolved oxygen	disso2	Garcia et al. (2006)	ml l ⁻¹
СНЕМ	Nitrate Nitrate	nit	Garcia et al. (2006)	μmol l ⁻¹
J	Phosphate	phos	Garcia et al. (2006)	μmol l ⁻¹
	Salinity	sal	Boyer et al. (2005)	PSS
	•			
	Silicate	sil	Garcia et al. (2006)	μmol l ⁻¹
TEMP	Temperature	temp	Boyer et al. (2005)	$^{\circ}\!\mathbb{C}$

Table 3. Test AUC values for Maxent model of Octocorallia and Scleractinia taxa and for six scleractinian species in the Brazilian continental margin, based in a single variable. A value close to 0.5 indicates a model no better than a random prediction, values greater than this and closer to 1 indicate models with better predictive power. A value of 1 indicates a theoretically perfect model. Values in bold indicate the main variable of each categorical group and which were selected to run the final models with the exception of arag_orr which was used to Scleractinia and the scleractinian species due their ecological importance (See section 2.2. Variables selection and contribution). Category and variable name abbreviations are presented in Table 2.

	VARIABLE	SCLERAC TINIA	OCTOCOR ALLIA	C. DEBIL IS	DELTOCYA THUS SPP.	E. ROSTR ATA	L. PERTU SA	M. OCUL ATA	S. VARIAB ILIS
	arag_orr	0.9525	0.9248	0.9671	0.953	0.9612	0.9624	0.9586	0.9604
CARB	arag_stein	0.9562	0.9233	0.9691	0.9234	0.9588	0.9427	0.9757	0.9135
	cal_orr	0.9579	0.9269	0.9663	0.9524	0.9648	0.9634	0.9637	0.9736
	cal_stein	0.9567	0.9206	0.9697	0.9255	0.9642	0.9487	0.9763	0.9256
	srtm30	0.9664	0.9311	0.9737	0.9659	0.9913	0.9877	0.9951	0.9885
	roughness	0.5204	0.5195	0.475	0.6183	0.6258	0.5883	0.5	0.6505
	rugosity	0.5518	0.6296	0.5243	0.6131	0.3548	0.5759	0.3915	0.6288
	slope	0.599	0.7215	0.4622	0.5222	0.7734	0.7702	0.8024	0.756
BATH	TPI	0.7852	0.5012	0.7461	0.782	0.8196	0.7119	0.9248	0.8564
	TRI	0.7088	0.483	0.6351	0.5874	0.7472	0.6516	0.8489	0.7573
	aspect	0.7332	0.4834	0.6824	0.7362	0.7748	0.6292	0.8729	0.744
	eastness	0.4767	0.5079	0.4937	0.5686	0.431	0.6141	0.5	0.6238
	northeness	0.5467	0.6074	0.5552	0.6484	0.4031	0.5142	0.5	0.5696
	plancurve	0.602	0.7327	0.4447	0.5135	0.763	0.7649	0.8147	0.7787
	longcurve	0.7057	0.7277	0.4079	0.5455	0.7977	0.7677	0.8069	0.7629
	tangcurve	0.5981	0.7435	0.4055	0.5352	0.7673	0.7676	0.8106	0.7608
HY	regfl	0.8705	0.9231	0.9187	0.7648	0.9422	0.8762	0.9566	0.8705
	verfl	0.7004	0.6403	0.33	0.2592	0.743	0.2374	0.7354	0.5
	lutzs	0.8487	0.7848	0.947	0.9316	0.9044	0.8349	0.9645	0.7948
	modismax	0.8086	0.8456	0.9491	0.7766	0.9128	0.8689	0.9669	0.8357
PROD	modismean	0.8351	0.8334	0.9498	0.8157	0.9265	0.9004	0.9779	0.8681
	modismin	0.8086	0.8456	0.9491	0.7766	0.9128	0.8689	0.9669	0.8357
	POC	0.9369	0.8621	0.9662	0.9555	0.9878	0.9727	0.9931	0.978
	vgpmean	0.8439	0.809	0.9544	0.8389	0.9449	0.8847	0.9706	0.8819
	aoxu	0.8195	0.8954	0.9126	0.677	0.6107	0.7846	0.6575	0.6625
OXY	disso2	0.8913	0.939	0.8654	0.8969	0.9083	0.9375	0.9671	0.9477
	poxs	0.7796	0.8992	0.894	0.6299	0.5998	0.7486	0.4196	0.7295
	dic_stein	0.8889	0.9214	0.9345	0.7986	0.8179	0.7632	0.9426	0.6993
	nit	0.8281	0.8829	0.8761	0.7474	0.5964	0.8172	0.6385	0.6625
	•								

	phos	0.8442	0.9249	0.8669	0.8148	0.6673	0.868	0.6667	0.7377
CHEM	sal	0.8962	0.9082	0.8425	0.6082	0.784	0.8779	0.5401	0.9445
	sil	0.9145	0.9273	0.9422	0.8868	0.9312	0.9158	0.9782	0.8753
TEMP	temp	0.9618	0.9309	0.9678	0.953	0.9855	0.9825	0.9951	0.9776

Table 4. Test AUC values for Scleractinia, Octocorallia and six different scleractinian species models, based in a single variable model. Values corresponding to the three most significant variables for each taxon are in bold. Variable name abbreviations are presented in Table 2.

	Scleractinia	Octocorallia	C. debilis	L. pertusa	M. oculata	S. variabilis	E. rostrata	Deltocyathus
AUC			aevius	periusa	осиши	variabilis	rostrata	spp.
calc-orr		0.9403						
arag-orr	0.9457		0.9694	0.9565	0.9543	0.9671	0.9403	0.9683
srtm30	0.9518	0.9492	0.9784	0.9882	0.9812	0.9877	0.9493	0.9595
regfl	0.8812	0.8234	0.9223	0.8743	0.916	0.8874	0.8234	0.6203
POC	0.9214	0.8326	0.9685	0.9335	0.8644	0.9748	0.8326	0.9434
diso2	0.8941	0.9206		0.934	0.8869	0.9431	0.9206	0.8913
aoxu			0.8877					
sil	0.8864	0.8639	0.9358	0.9088	0.9527		0.8639	0.9484
sal						0.9905		
temp	0.9424	0.9281	0.9698	0.98	0.9761	0.969	0.9281	0.9635

Table 5. Niche comparison for cold water corals in the Brazilian continental margin. Niche overlap values Schoener's *D* (Schoener, 1970; Broennimann et al., 2012) and the significance of similarity and equivalence tests are giving for each pair-wise comparison (ns: not significant). The higher overlap value is presented in bold and the lowest in italics.

Tá	xon	Niche Overlap (D)	Niche similarit y	Niche equivalence
а	b		a – b and b - a	
C. debilis	Deltocyathus	0.89	Similar	Different
	spp. E. rostrata	0.01	ns	Different
	L. pertusa	0.72	Similar	Different
	M. oculata	0.32	Similar	Different
	S. variabilis	0.008	Similar	Different
Deltocyathus	E. rostrata	0.04	ns	Different
spp.	L. pertusa	0.80	Similar	Different
	M. oculata	0.40	Similar	Different
	S. variabilis	0.035	Similar	Different
E. rostrata	L. pertusa	0.21	ns	Different
	M. oculata	0.48	Similar	Different
	S. variabilis	0.77	Similar	Different
L. pertusa	M. oculata	0.57	Similar	Different
_	S. variabilis	0.20	Similar	Different
M. oculata	S. variabilis	0.41	ns	Different
Octocorallia	Scleractinia	0.28	ns	Different

Electronic supplementary materials

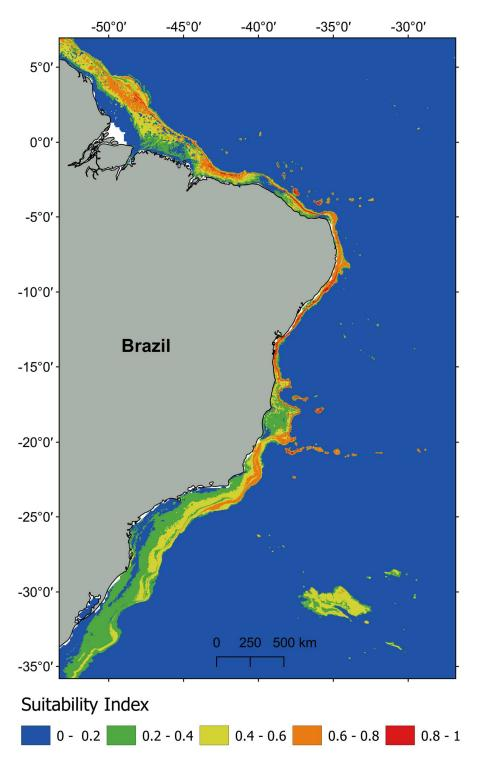


Figure 1. Habitat suitability prediction for Octocorallia in the southwest Atlantic Ocean. The legend indicates the habitat suitability index from 0 to 1 as the maximum suitable pixels.

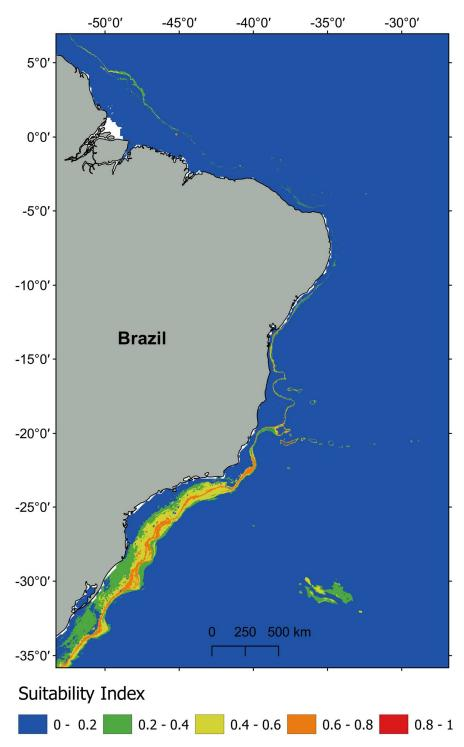


Figure 2. Habitat suitability prediction for Scleractinia in the Brazilian continental margin. The legend indicates the habitat suitability index from 0 to 1 as the maximum suitable pixels.

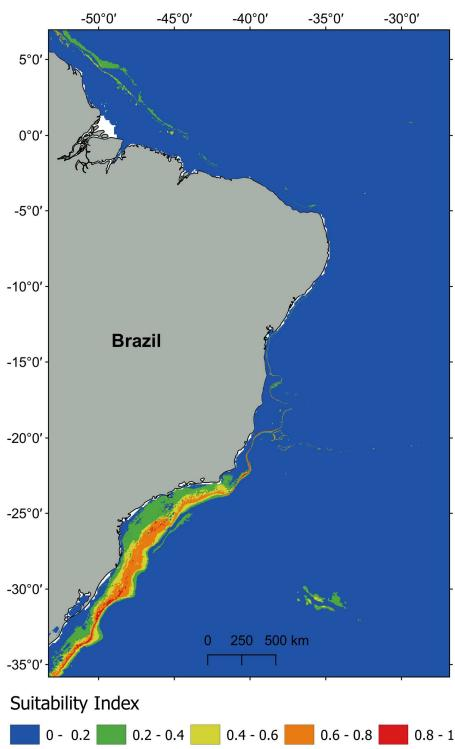


Figure 3. Habitat suitability prediction for *Cladocora debilis* in the Brazilian continental margin. The legend indicates the habitat suitability index from 0 to 1 as the maximum suitable pixels.

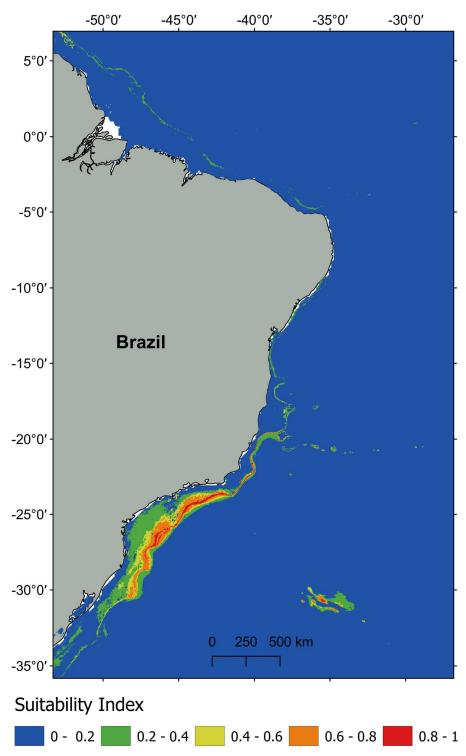


Figure 4. Habitat suitability prediction for *Deltocyathus* spp. in the Brazilian continental margin. The legend indicates the habitat suitability index from 0 to 1 as the maximum suitable pixels.

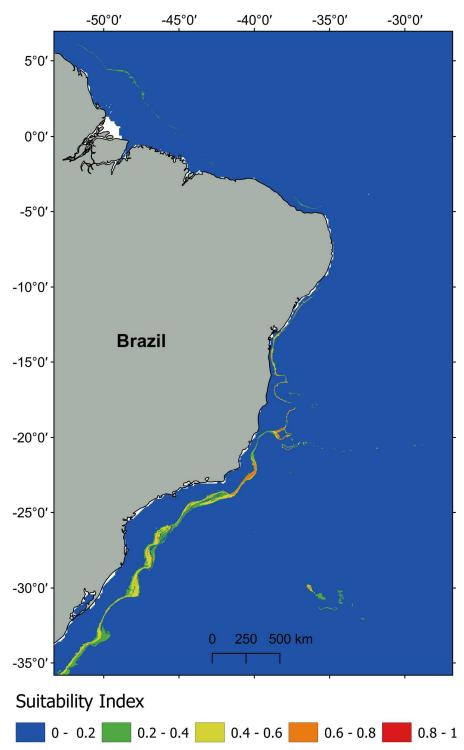


Figure 5. Habitat suitability prediction for *Lophelia pertusa* in the Brazilian continental margin. The legend indicates the habitat suitability index from 0 to 1 as the maximum suitable pixels.

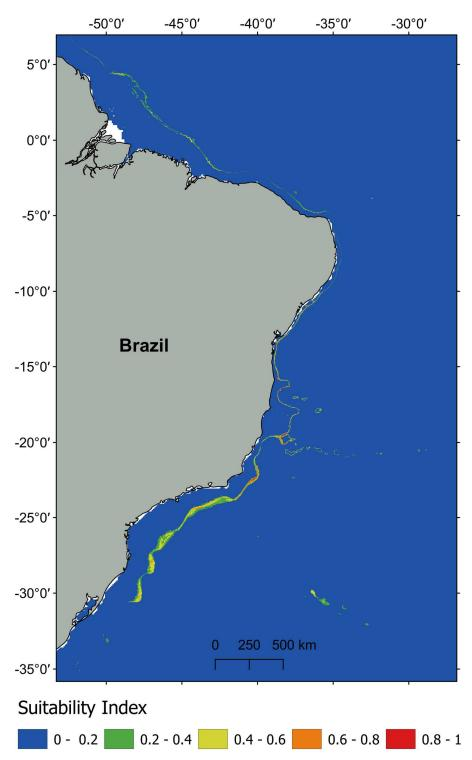


Figure 6. Habitat suitability prediction for *Madrepora oculata* in the Brazilian continental margin. The legend indicates the habitat suitability index from 0 to 1 as the maximum suitable pixels.

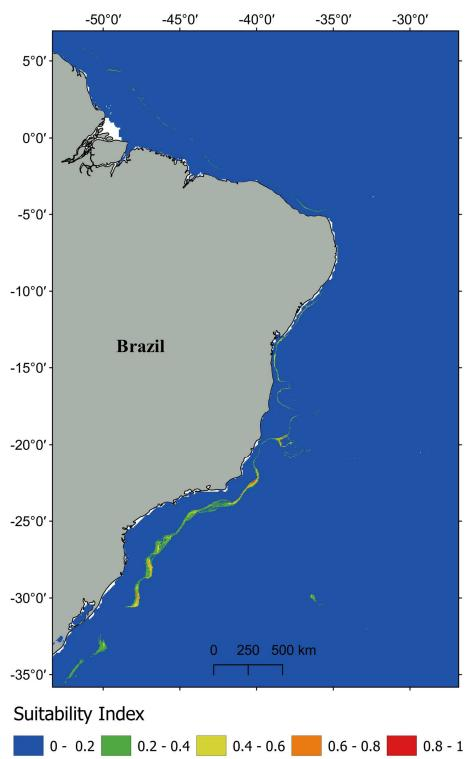


Figure 7. Habitat suitability prediction for *Enallopsammia rostrata* in the Brazilian continental margin. The legend indicates the habitat suitability index from 0 to 1 as the maximum suitable pixels.

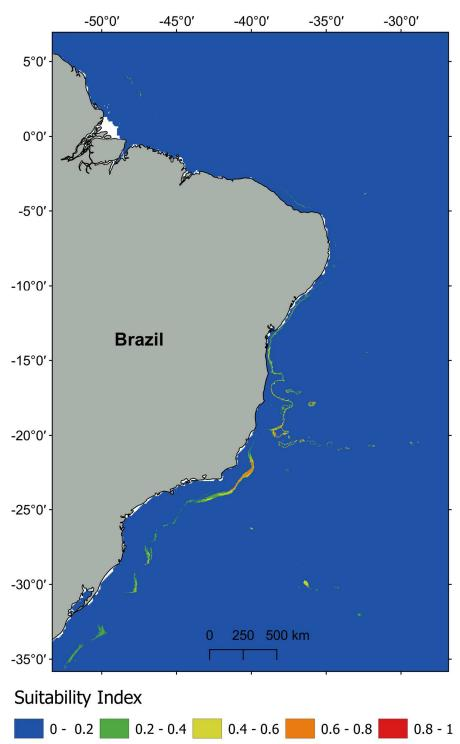


Figure 8. Habitat suitability prediction for *Solenosmilia variabilis* in the Brazilian continental margin. The legend indicates the habitat suitability index from 0 to 1 as the maximum suitable pixels.